## City of Newton Committee of the Whole

# Village Center Rezoning Phase 4: Version 2.0 Draft Zoning

June 20, 2023

## Zoning Redesign

## Agenda

## 1. Introduction

- a. Village center goals
- b. Challenges facing Newton
- c. Purpose of village center rezoning

## 2. Village Center Overlay District (VCOD) Zoning Proposal

- a. Overview
- b. Development and design standards

## 3. MBTA Communities and VCOD


- a. General requirements
- b. Newton requirements and VCOD compliance
- c. Deadline for compliance

## 4. Expected Outcomes to VCOD Zoning

- a. Benefits to the City
- 5. Engagement and Outreach
- 6. Conclusion
  - a. Timeline and next steps

## Village Center goals

Build upon existing successes and strengths to create vibrant village centers



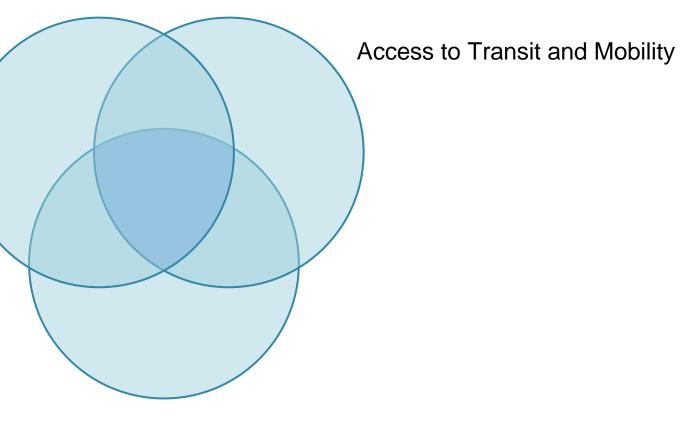
utile

## Village Centers can Address Challenges Facing Newton

- 1. Lack of housing options (size, price point, and accessibility)
- 2. Struggling local business trying to compete with online retail
- 3. Climate change
- 4. Transportation and traffic issues
- 5. Aging in place / welcoming new families
- 6. Lack of space to gather and socialize

**Metrics for Successful Village Centers** 

High Mix of Uses



**Strong Local Population** 

## Why Updates are Needed

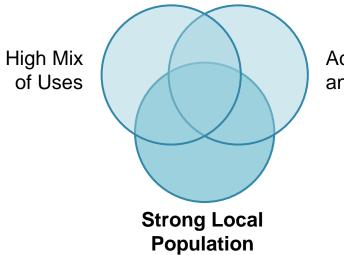
Multi-family housing is difficult to build or not allowed



### One and two-story retail in Newton Centre

Source: Community Vision Kit Submissions

utile




Access to Transit and Mobility

Vision Kit submission of housing above retail

## Why Updates are Needed

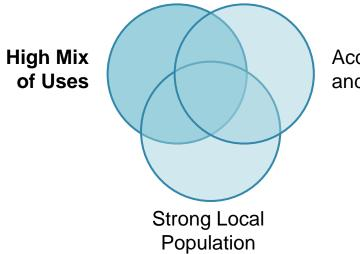
Restrictions make it difficulty for businesses to open and grow



### Vacant commercial spaces

Source: EDC 2020 COVID Recovery Plan, Project Pop-Up, Boston Globe

utile



Access to Transit and Mobility



### Pop-up Commercial Space in Newton Highlands

## Why Updates are Needed

Parking requirements prevents quality design (buildings, streetscape, open space)

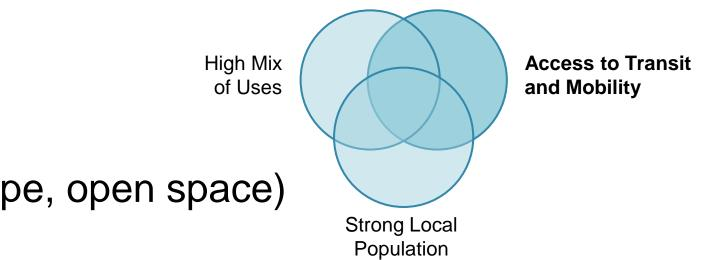




### Austin Street parking lot, pre-development

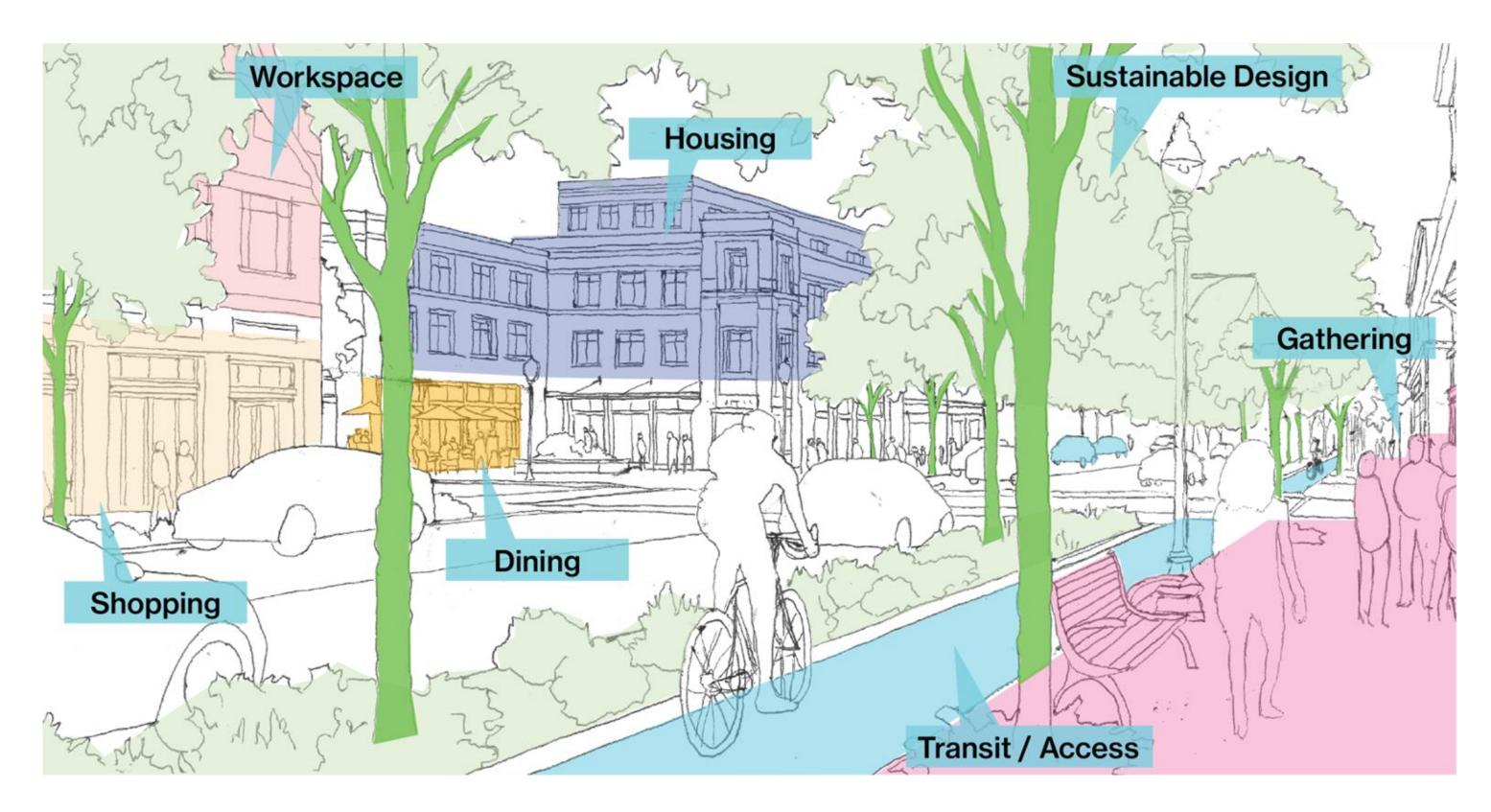
Source: City of Newton, Newton Community Pride

utile



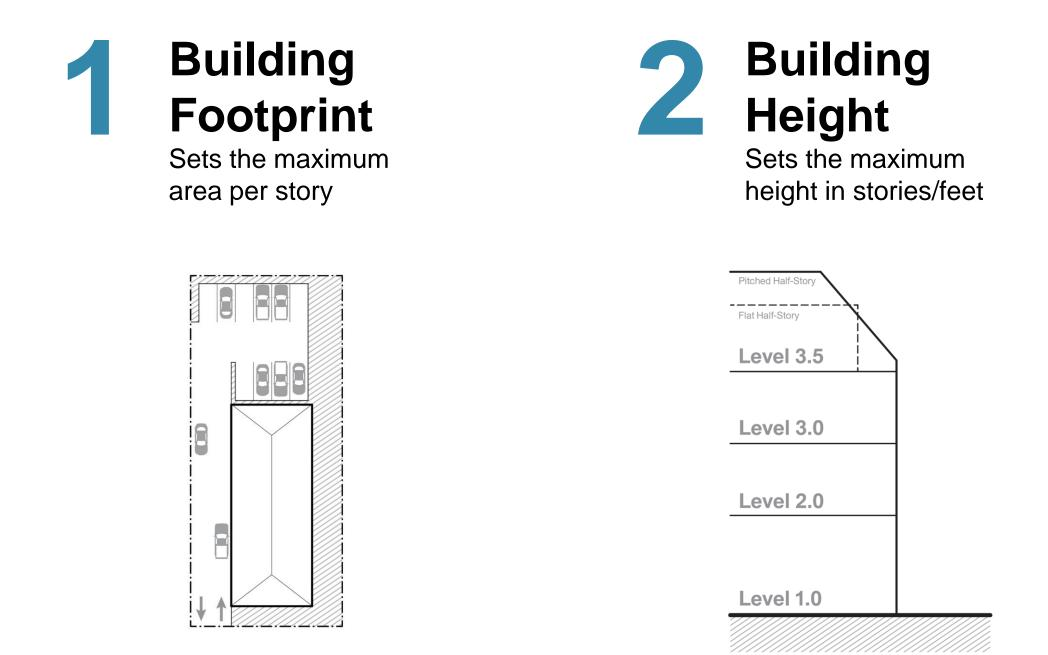
### Bram Way Plaza hosting live music

## Intended Outcomes - Achieving the Community Vision

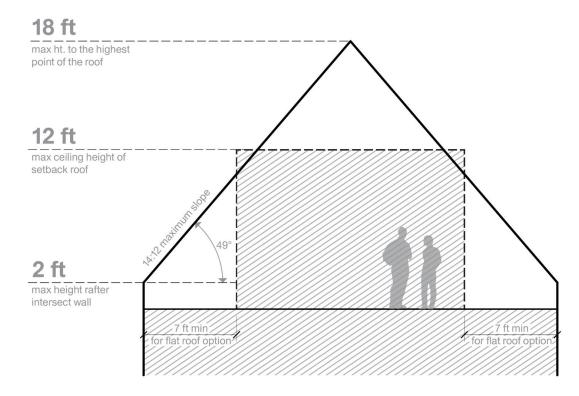


- Zoning approach
- Development and design standards

This code regulates urban form through the following principal mechanisms:



# **Back States and State**



### Zoning Approach

\*The figures below represent proposed by-right zoning allowances for new construction

## MRT\*

## 2.5 Stories **40** Feet tall, max. 1,500 SF, max. Footprint

Residential development allowed



### VC2

**3.5** Stories 62 Feet tall, max.

**10,000** SF, max. footprint

Mixed Use/Commercial, & **Residential development** allowed



\* MRT metrics may be revised based on financial feasibility and urban form studies

VC1

**2.5** Stories

45 Feet tall, max.

development allowed

VC3

allowed

4.5 Stories

75 Feet tall, max.



### **4,000** SF, max. footprint

Residential & Limited Retail



Mixed Use/Commercial, & Residential development



## Citywide Map

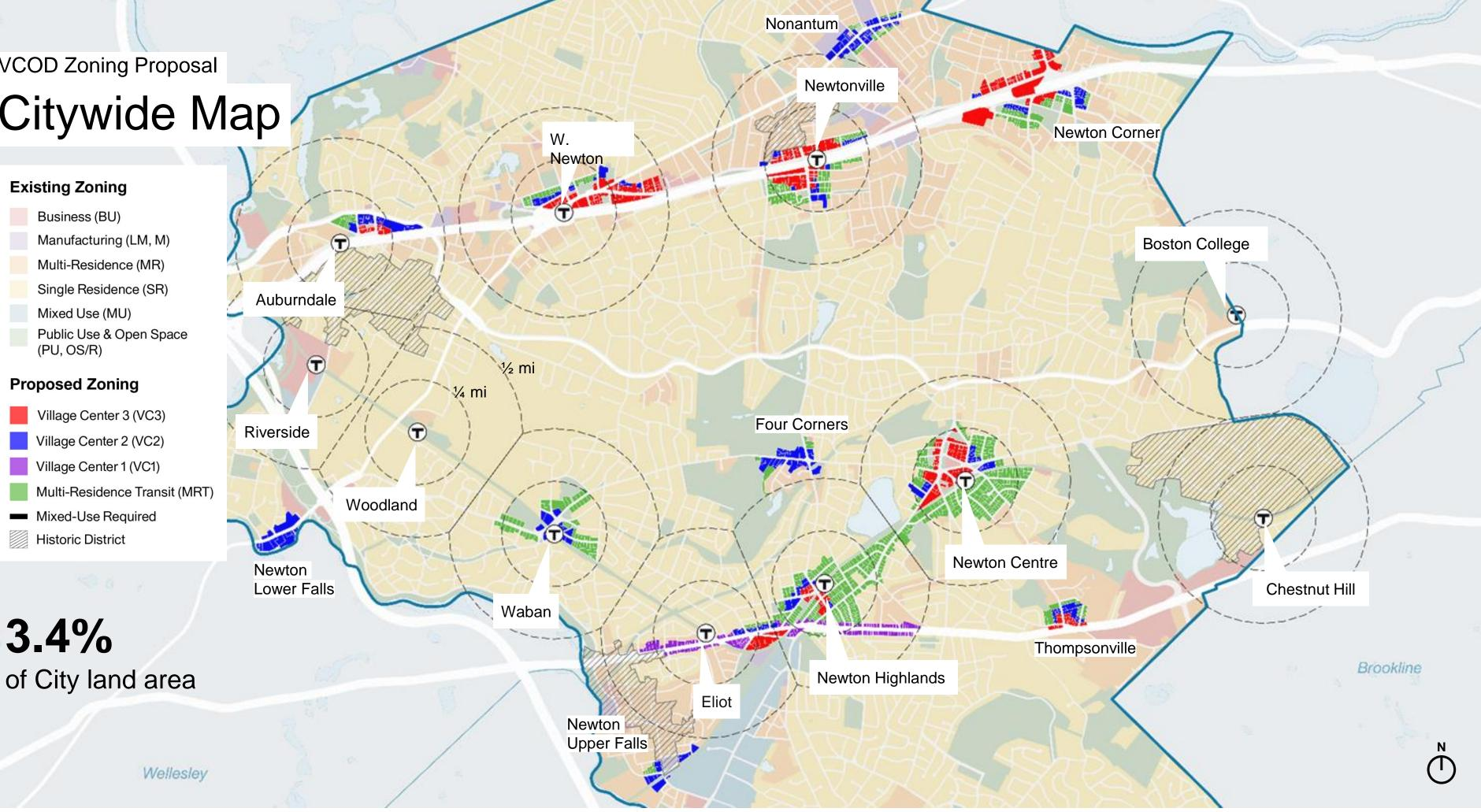
#### **Existing Zoning**

- Business (BU) Manufacturing (LM, M) Multi-Residence (MR) Single Residence (SR) Mixed Use (MU)
- Public Use & Open Space (PU, OS/R)

#### **Proposed Zoning**

- Village Center 3 (VC3) Village Center 2 (VC2) Village Center 1 (VC1) Multi-Residence Transit (MRT)
- Mixed-Use Required
- Historic District

3.4%



## Design Requirements Ensure Quality Buildings

Building Footprint (area in square feet)

Building Height (number of stories\*)

#### Half-Story

uilding

m

the

haping

 $\overline{\mathbf{O}}$ 

- Height, max. (in feet)
- Stepback (7', min.)

Pitched Roof Slope (max. pitch 14:12)

Ground Story Height, min./max. (in feet)

#### **Ground Story Active Uses**

- Front Elevation width (100%)
- Fenestration (% of Front Elevation area)
- Glazing Standards (% VLT, % VLR)

Facade Articulation (max. continuous facade length)

Architectural Features, controlled by dim. standards

- Awnings
- Canopies
- Bays
- Balconies

Building Entrances (number, location, and articulation)

Roof Features (list of allowed features)

#### **Mechanical Equipment**

- Roof Screening and Setbacks (10', min.)
- Location of wall-mounted equipment

\*max height capped in feet

**Building Placement** 

Building Setbacks (distance in feet)

Building Separation (distance in feet)

#### **Building Placement**

- Facade Build-Out Ratio, min. (% of lot width)
- Sidewalk width (12', min.)

#### Usable Open Space, lots greater than 30k sf (% of lot)

#### **Parking Placement**

- Parking Setbacks (distance in feet)
- Access (allowed location)

#### **Curb Cuts and Driveways**

- Access (allowed location)
- Width, max. (in feet)
- Number per street frontage
- Distance from intersection (in feet)

#### Surface Parking Lot Design

- Landscaped strip, controlled by dimensional standards
- Screening requirements

#### Loading

- Access (allowed location)
- Screening requirements

#### **Service Areas**

- Location
- Screening requirements

## Walnut St, Newtonville: Existing





Existing Street View

### **Existing Context**

Uses: single-story small retail; two-story bank; threestory function hall with ground story retail



## Walnut St, Newtonville: Potential Development

#### **Design Standards**

#### 1. Building Placement:

When development occurs on any lot abutting a sidewalk that is <12' in total width, inclusive of the Furnishing Zone, buildings must be set back an additional distance such that a paved area meeting City sidewalk standards of at least 12' width is provided, inclusive of the Furnishing Zone.

#### 1. Building Entrances:

Principal entrances must either be recessed from the plane of the facade, or have a projecting Awning or Canopy, to signal building entry and provide adequate protection from the elements.

#### 1. Architectural Features: Canopy

A wall-mounted structure that provides shade and weather protection over a storefront or building entrance.

#### 1. Fenestration:

For ground story fenestration, glazing must have a min. 60% Visible Light Transmittance (VLT) and no more than 15% Visible Light Reflectance (VLR) as indicated by the manufacturer.

#### 1. Number of Stories:

A pitched roof may be composed of roof planes with different slopes. The slope of any pitch must not be greater than 14:12 (49 degrees). The roof rafters must intersect the wall plate or top of wall frame of the exterior walls at a height no more than 2' above the finished floor of the half-story.

#### 1. Half-Story Step-Back:

A required distance that certain upper stories of a building must be recessed from the plane of the facade of the stories below.

#### 1. Parking Lot Access:

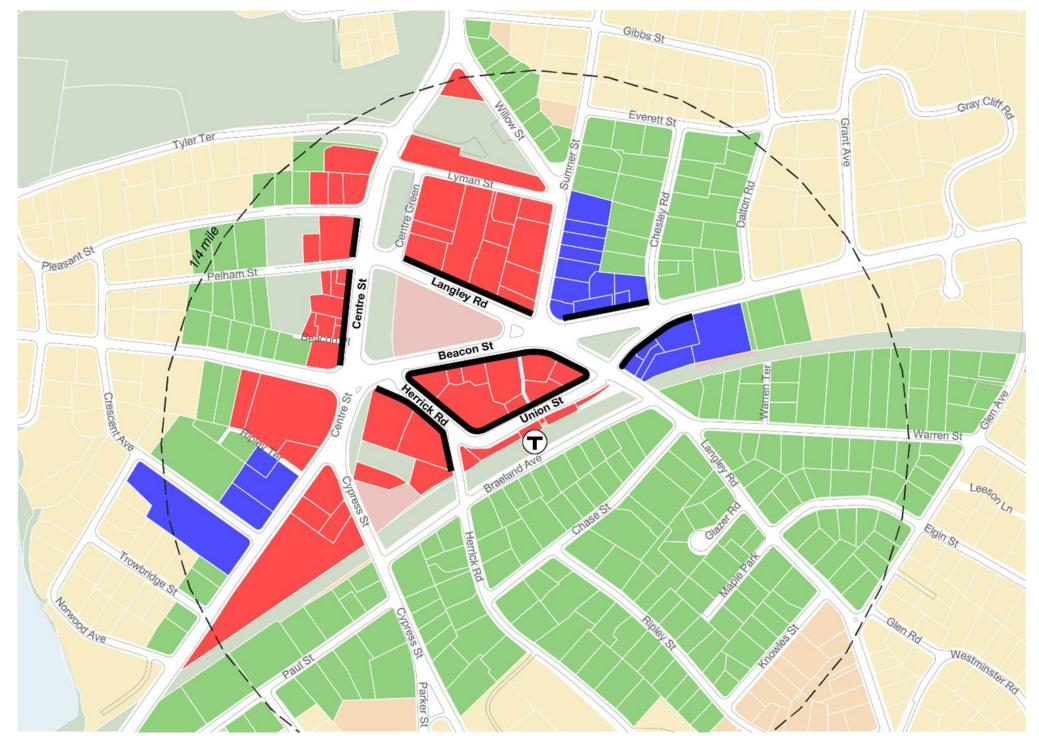
Access to parking lots and structures parallel to the Front Elevation is prohibited when access along another lot line is available.



## Mixed Use Required

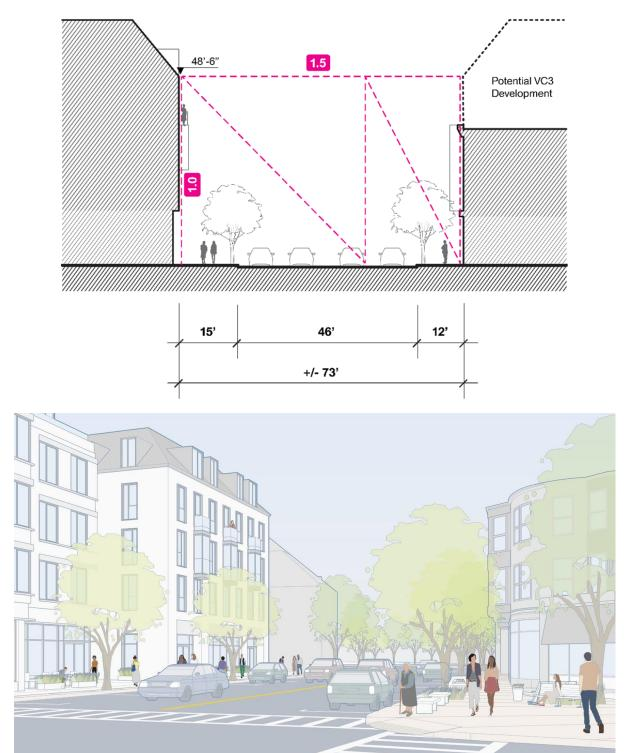
## Promote vibrancy and placemaking in village centers

- Lots with Mixed Use Priority Street frontage must provide ground story Active Use space for 100% of the total width of the building
- Lots with Mixed Use Priority Street frontage must provide Active Use space at a minimum depth of 25'
- Only VC2 and VC3 lots are considered for Mixed-**Use Priority Streets**

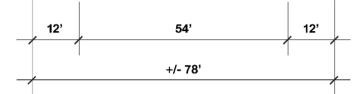


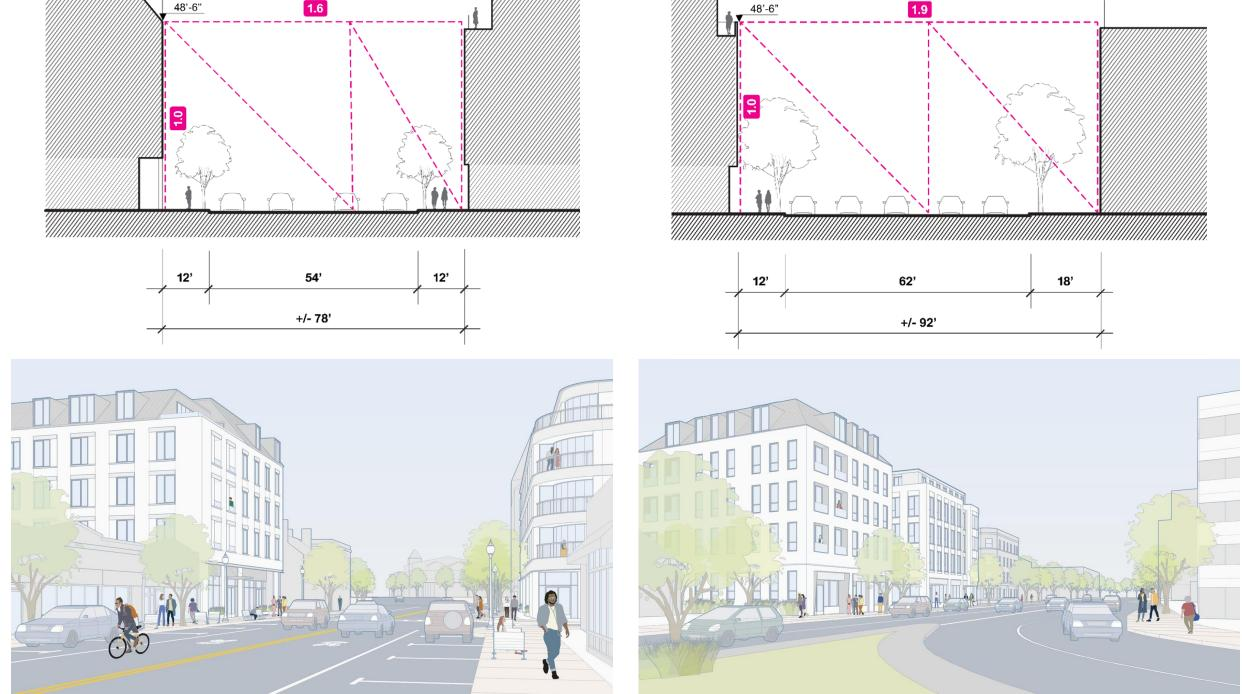
Newton Centre Mixed-Use Priority Streets map

## Potential Development in Different VCs



1.6 48'-6"





### Lincoln St, Newton Highlands

### Walnut St, Newtonville

### Washington St, Newton Corner

### Zoning Approach

## Alignment with Newton's Historical Development Patterns



Newtonville



Newtonville



Upper Falls




Newton Corner



Newton Corner



Newton Centre



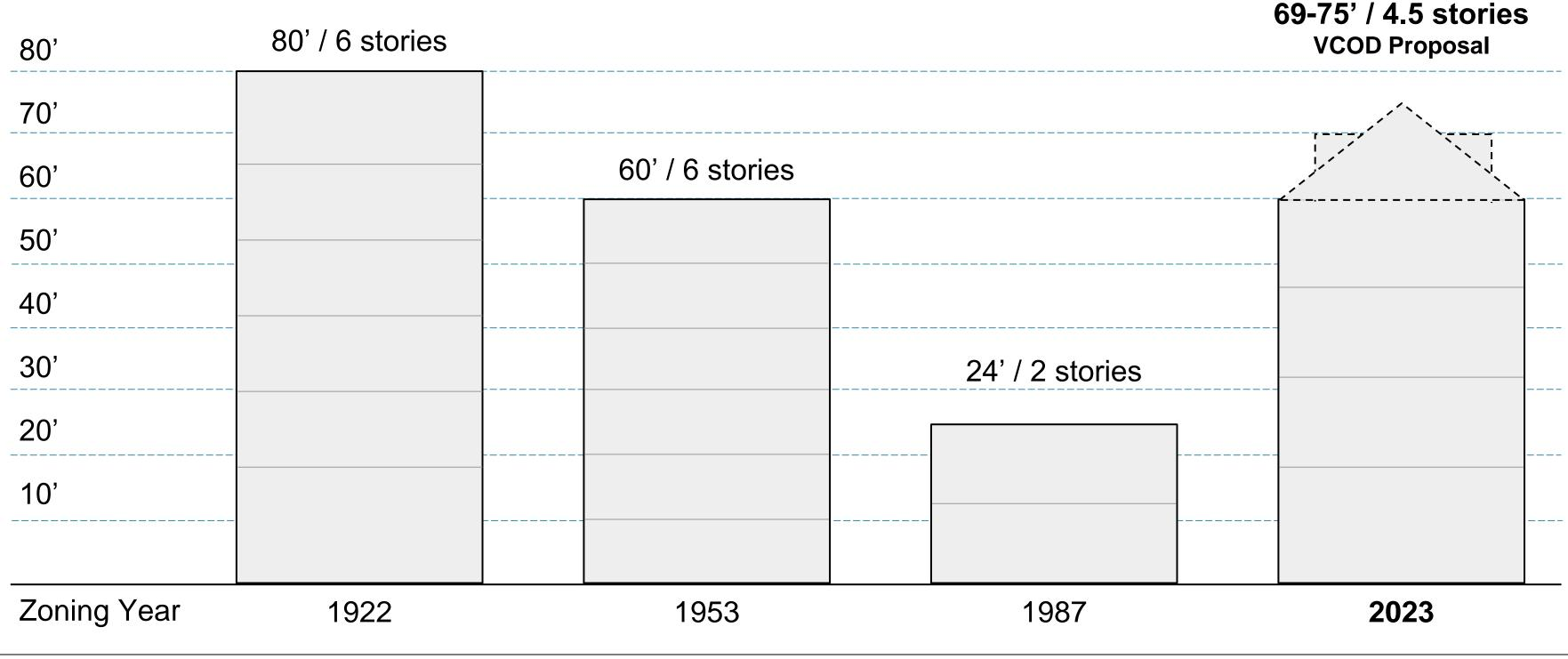
West Newton



Thompsonville

## Alignment with Newton's Historical Development Patterns

## Maximum By-Right Building Heights Allowed in Village Centers



## Parking Requirements, Allowed but not Required



No curb cuts or garage entryways along Main Street - Brattleboro, VT

- Not requiring parking improves:
  - Streetscape/pedestrian experience
  - Environment
  - Traffic congestion
  - Cost of construction
- Half of existing multifamily parking sits empty



Unused parking from Newton multi-family housing

## More Affordable Housing Provided


		Current Zoning	urrent Zoning Proposed Zoning*	
		Base Conditions	Option 1 (VC2 and VC3)	Optior (VC3 on
Allows For	Height Bonus (stories)	N/A	+1	+2
	Building Footprint Bonus (sq ft)	N/A	+2,500	+2,50
	Required Affordable Units (min)	17.5%	25%	30%
Must Provide+	Required AMI for Affordable Units++	50-80% Rental / 80% Ownership		

\* Bonus cannot be used within 50 feet of a lot line abutting a MRT or residential district.

\*\* VC3 lots abutting a VC1, MRT, or residential district cannot opt in.

+ Both options has been analyzed for financial feasibility with no additional City funding/resources

++ The average AMI can be no more than 65% AMI for a rental development



- More opportunities for base requirements:
  - Applies to all 7+ unit projects
- Bonus option for more and deeper levels of affordable housing

- General requirements
- Newton requirements and VCOD compliance
- Deadline for compliance

## MBTA Communities and VCOD Introduction to the Statute

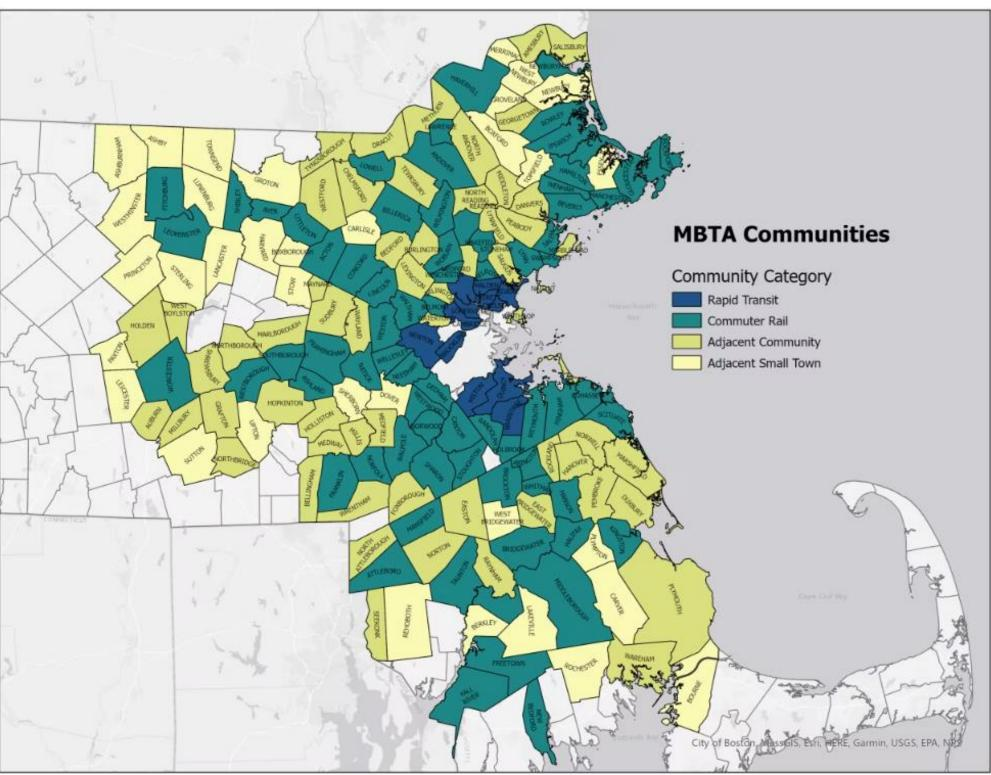
- Also known as "Section 3A" (Mass. General Laws c.40A §3A)
- Requires communities with MBTA access to have at least one zoning district which permits multi-**3+** *units* — family development as of right

  - Site plan review may be required ... within the parameters established by the applicable case law. Site plan approval may regulate matters such as vehicular access and circulation on a site, architectural design of a building, and screening of adjacent properties. Site plan review should not unreasonably delay a project nor impose conditions that make it infeasible or impractical to proceed with a project that is allowed as of right and complies with applicable dimensional regulations. (https://www.mass.gov/info-details/section-3a-guidelines)

## "development may proceed without the need for a special permit, variance, amendment, waiver, or other discretionary approval"

## Newton is One of 177 MBTA Communities

Appendix I: MBTA Community Categories and Requirements (top 20 communities)					
Community	Community category	Minimum multi-family unit capacity*			
Cambridge	Rapid Transit	13,477			
Worcester	Commuter Rail`	12,642			
Quincy	Rapid Transit	11,752			
Somerville	Rapid Transit	9,067			
Newton	Rapid Transit	8,330			
Brookline	Rapid Transit	6,990			
Malden	Rapid Transit	6,930			
Lowell	Commuter Rail	6,522			
Medford	Rapid Transit	6,443			
Revere	Rapid Transit	6,135			
Brockton	Commuter Rail	5,596			
Lynn	Commuter Rail	5,517			
Everett	Rapid Transit	4,552			
Lawrence	Commuter Rail	4,501			
Framingham	Commuter Rail	4,355			
Haverhill	Commuter Rail	4,189			
Waltham	Commuter Rail	3,982			
Weymouth	Commuter Rail	3,813			
Braintree	Rapid Transit	3,769			
Taunton	Commuter Rail	3,745			



The total unit capacity across all MBTA Communities is over 280,000 residential units

## Criteria for compliance

### 1A. District Shape, Size, and Density

- Contiguity standards- 50% of land area in one contiguous district, all districts at least 5 acres
- Minimum district(s) area
- Gross Density requirement

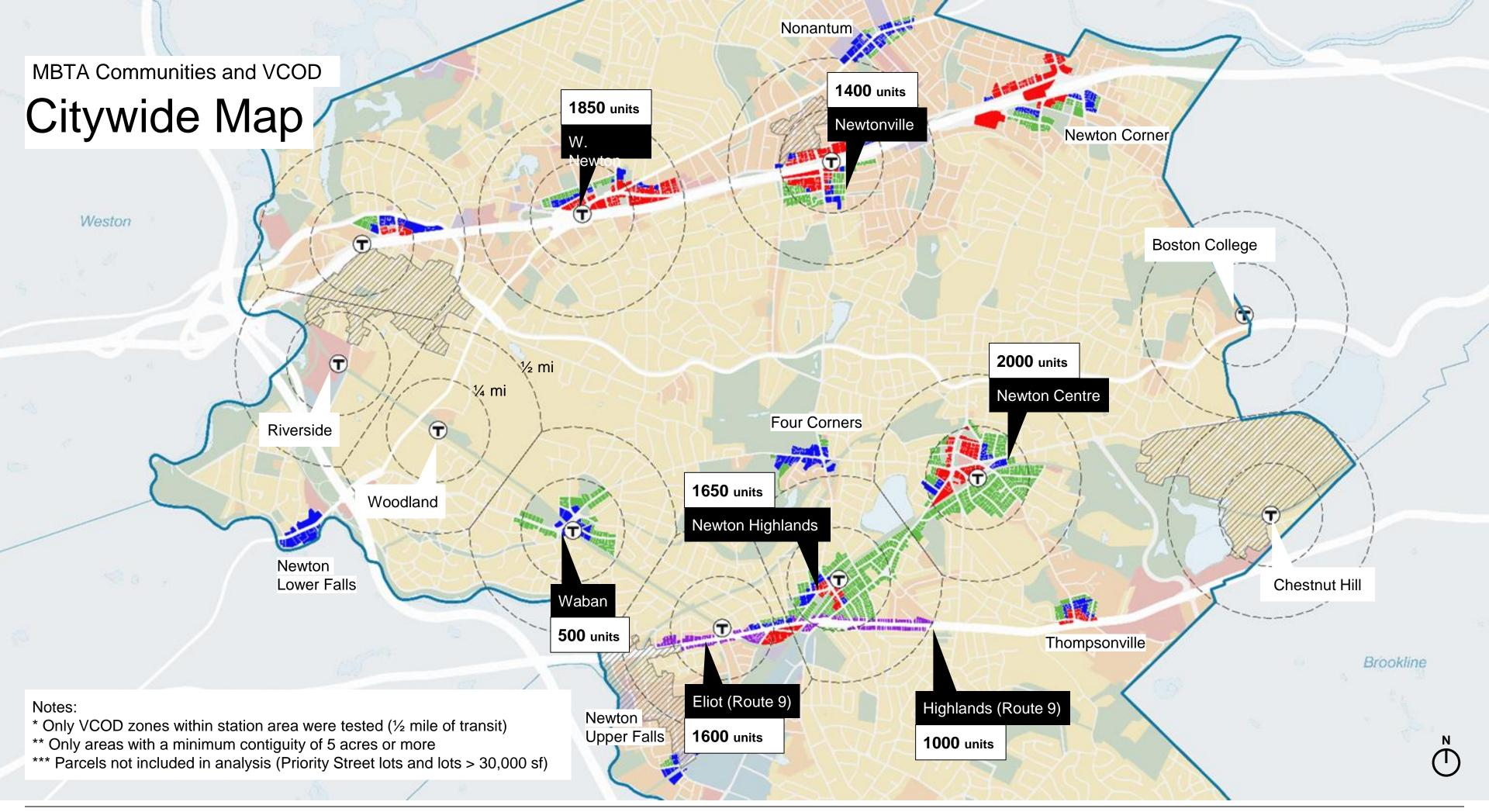
### **1B. Zoning Standards**

- Setbacks, height limits, parking requirements, etc. allowed
- No age restrictions
- No required ground floor  $\bullet$ commercial
- No restrictions on # of bedrooms, size of bedrooms, # of occupants

8,330 unit capacity

2. Multi-Family Unit Capacity

This is simply a zoning capacity - not a requirement to *build* a certain number of units



## Version 2.0 VCOD Meets MBTA Compliance

### **MBTA Compliance Summary (rounded)**

	MBTA Requirements (min.)	Version 2.0 VCOD Results	MBTA Compliant
Unit Capacity	8,330 units	10,000 units	YES
Aggregate Gross Density	15 units/acre	35 units/acre	YES
Total Land Area	50 acres	288	YES
% of District to be Located in Station Area	90%	100%*	YES
% of Contiguous Land for Multi-Family Zoning District(s)	50%	69%	YES
Notes: * Only VCOD zones within station area were tested ** Parcels not included in analysis (Priority Street lots and lots greater than 30,000 sf) *** Assumes no minimum parking requirements		Must meet every requirement to reach compliance by Decem 31, 2023 deadline	ber

# Expected Outcomes to VCOD Zoning

Benefits to the City

# Expected Outcomes to VCOD Zoning Benefits to the City



## New housing options

New housing will provide options at sizes and price points that currently do not exist in Newton

Opportunities for older adults to downsize

Less expensive options for young adults and families

New affordable and accessible housing

New housing will be energy efficient



## Support for businesses

Increased customer base

Less onerous requirements

Greater height for first floor uses

Wider sidewalks



## Sufficient city services

New housing would be near transit and in walkable village centers, reducing congestion

Limited number of new students living in recent mixed use buildings

Opportunities to coordinate with schools and other city services

Increased tax revenue

# Engagement and Outreach

Community engagement efforts to date

**Engagement and Outreach** 

## **Community Groups Engaged Neighborhood Area Councils Councilors**

- Newton Highlands **Newtonville NAC**
- **Upper Falls NAC** 
  - Waban NAC

### **Commissions, Committees & Departments**

- **Commission on Disability**
- **Council on Aging**
- Youth Commission
- **Department of Health & Human** 
  - Services (workers)
- **Department of Planning &**
- **Development (workers) Historic Newton**
- Human Rights Commission
- **Newton Senior Center**
- Transportation Advisory Group **Economic Development** 
  - Commission
- Citizens Commission on Energy Parks, Recreation + Culture Planning & Development Board

Reached out to all Councilors 12 Councilors of 5 Wards

## **Stakeholders**

- **350Mass Newton Node Bike Newton Boston College Graduate Student Union Boys & Girls Club Chestnut Hill Association Chinese American Association** of Newton (CAAN) Cultural Development (City)
- **Culture Center of Taipei Economic and Cultural Office Defund Newton Police** Engine6
  - Families Organizing for Racial Justice (FORJ)
  - **FUUSN Social Action Council Green Newton**
  - **Green Newton School** Connections

- Newton
- New Art Center
- Engagement Residents **Newton Community**
- Association (NICA) **Newton Lower Falls**
- **Neighbors**
- Courses

co-hosted focus group submitted a Vision Kit staff tabled at event of

**Green Newton - Youth Group** Harmony Foundation Hyde Community Center League of Women Voters -

Myrtle Baptist Church **Newton Center for Civic** Newton Coalition of Black

**Development Foundation** Newton Housing Authority Newton Interfaith Clergy **Improvement Association** Newton Neighbors Helping NNHS & NSHS's Sustainability

Newton Open Studio

Newton Public School System (PTOs + Teachers + Social Workers + Students)

- **Newton Talks Race Newton Teachers Association NNHS NextGen Voices Right-Size Newton** Safe Routes to School Task Force
- St. Mary of Carmen Society
- **Team Sangiolo Temple Emanuel Social Justice** Group

**Temple Shalom** 

The Village Bank

Tour de Newton **U-CHAN** 

> Understanding Our Differences Waban Improvement Society Welcoming Newton

**Engagement and Outreach** 

## **Engagement Process**

## **Phase 1: Visioning**

Quantitative and Qualitative Research (April 2021 - April 2022)

- Vision Kit: 290 participants; 102 submissions
- Online interactive forum: 1,249 participants
- Equitable focus groups: 139 participants; 18 community facilitators
- Economic Development engagement: 41 participants
- **On-the-spot surveying:** over 500 engaged in person

## **Phase 2: Workshopping**

Zoning Framework (May - Oct 2022)

- Library exhibit: up from Sept 1 Oct 17
- Feedback tool
- Focus groups: 3 total
- Community Engagement Network: 90 members

## **Phase 3: Refining**

Version 1.0 Zoning Text and Map (Nov 2022 - Jan 2023)

- Info sessions: 7 to discuss Version 1.0 maps
- Postcards mailed to owners within VCOD
- **ZAP meetings:** 2 meetings opened up to feedback from community groups


## **Phase 4: Finalizing**

Public Hearing and Beyond (Feb 2023 - Present)

- Public Hearing: opens June 26
- Postcards mailed to owners/occupants within VCOD and abutters: 6,039
- Zoning and Planning Committee: discussed at 40 ZAP meetings



NHA & NHN in Newton Centre



#### Newton Public Library Exhibit

NHA & NHN in Newtonville

Planning intern at Festa in Nonantum

# Conclusion

Timeline and next steps

## Next Steps

